

Route of the Coffee Smuggling

"USE OF NATURAL HERITAGE ECO-TOURISM"









European Union European Regional Development Fund











Route of the Coffee Smuggling


- Location: Portugal Alentejo- Marvão.
- Organiser: Municipality of Marvão.
- Date of the first edition: 2008.
- Geographical scope: International.
- Thematic objectives: Ø
 - to promote and preserve the natural heritage.
 - to preserve cultural heritage.
 - to maintain gastronomic traditions (migas de pão and coffee).
 - to promote physical exercise.
 - to attract Portuguese and Spanish tourists.
 - to fortify the links with our Spanish neighbors.

Route of the Coffee Smuggling

- 🔅 Resources needed: practical clothes and walking shoes.
- Evidence of success: in 2019, we had 200 people.
- Potential for learning or transfer: To preserve small facts of our history, so they won't be forgotten, bringing value to our region.







PR4 PERCURSO DO MVR CONTRABANDO DO CAFÉ



Pontos de Interesse / Plases of Interest

- Since the reports time controlsoreduced / Sinceport entropy ones 123
 Write ports a Controls with Historics of Parriaghe Controlptus 123
- these panalous intervals made and proceeding format
- · Zerra de Sautes / Cherrout pres ann
- Subversional / Research and and ()
 Calculate Headrowed / Versional along proved headrowed

-


- Carte / Convent
- The Party Product of the Party Willia / Honora Station of Party Street

digt de canduta / michina mile

alenteid

NATURAL

Exating the second



2.15

Descrição do percurso / Walking path description

5.9"

Large a participa e apercaria de retoren longuidar dar partaquers, toone pe evidense, der que entre el e recoso de indonance, discipano queste interder-supers, detai a prese, apercaria communication perior all'encomposition queste interder-supers, detai a prese, apercaria communication perior all'encomposition per queste totole o percurso. Ani integra parte de Balica en Processita, la preparerez processita formarropa, lastegas, Martes de Balica e Processita, la formateria, para que conte se concessitamisticano en complexita espectrativa. La formateria estatente complexitades estatentes insistentes espectrativas, la formateria per conte se concessitamisticano indexatile de mucres e enconditiones ne portenza de la posseriora forma periodes espectrativas. A que contratenza de la posserior espectrativas espectrativas indexatiles de mucres e acconditiones ne portenza de la posseriora para estatentes portenza commitmente espectrativas. A questa posseriores especiales mentenza periodes espectrativas. Canton de la contratenza de la posseriora espectrativas periodes espectrativas e acconditiones ne portenza de la posseriora para estatentes portenza commitmente de contrates acestrativas. Na posserio posseriores espectrativas periodes parte espectrativas acestrativas de la posseriora mucreata que estatemente periodes parte esta espectrativas de la forma de la posseriora para estatemente periodes parte de formante espectrativas de la posseriora mucreata que estatemente para para de la formante de la forma forma para estatemente espectrativas perior para estate de formante espectrativas de la posserio de la posseriora periodes para de formante espectrativas de la posseriora mucreata que estatemente para la posseriora de la poste de la postega a substatemente de la postega periode para de formante que terma de la postega a substatemente de la postega periode para de la postega a substate de la postega a postega a substatemente periode para de la postega a postega a substatemente de la postega periode para de la postega a pos

- 547 -

Destaques / Alignityhts

RATUREZA: no sub-contento das functions de indepente morriere a presia fondera, es area unita de indemedia Ariflanese price que entratado presia mentidada grifica a univen. Devinação para o preche apparte chatamia garía, a maior bermanas maneres da Energia poste arrayar unos menergiadora atar de Titoria, e para ao interimina, ao genero Catagonija.

AFTELANATO localization traditionali tem sance de casizeña, tenzera are madere de casizeñarez

EX3TRONOMIA: capa de se susse en anapado de farmajo chilos de cachaños, elhaño de cache pár de relaceur contamina Disponsigantel de cachañachelainea en maça tarte anananhaj, Castanna (CON).

AATURE is the university with of the rock and Joram we find the within Spanish defaunt and the new Satessar's sea. Rev queens, proof queens design and elegible, profiles values and news. Quecks rewrites part to the part present elegible, the descentation descent each rock is faring at a long part of at to 11 rest and the descentation descentation with the gauge at a set of at the 11 rest and the descentation descention with the set of an interval AAADUREAT. Summarian descention with the set of and the thermal

interpretation of communication and control party and control of the control party of controls of the control o

EXITEDEENT, map of reception lasts downardiftes of dills part, effects of alignet, the towards devised. Severe physical cale, upper tecrema animately part. Devenuel Protocole December of Origins.

Arrele ar sean engendlansi gad rez knowing fall for anning states	*CHAA		alentejo
	in terms of the		
	O serences rees	II Samere William	-

in per la distri di magliner Per per Areni denne e con regi in anne menderi in antegi manner inter and anne simare porta daring ant a den.

I percurse poste set afenuado are qualiper Aprova da s

us padeon figner sample durante o secilis o bei pissi escuero.



To promote and preserve the natural heritage.



















To maintain gastronomic traditions (migas de pão and coffee).







On a 13Km walking, of irregular relief, the cork-oak cover the granite outcrops.










To promote physical exercise.











The route is a tribute to the old smugglers of the border area, who along this walk still recount their adventures.










To preserve cultural heritage.













To fortify the links with our Spanish neighbours.










The Esparoeira cliff, where we can find a colony of griffons.












To attract Portuguese and Spanish tourists.













> Highlights

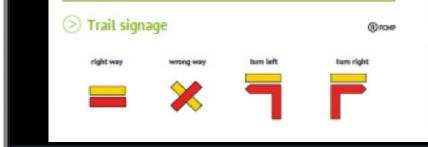
NATURE: in the undergrowth of the cork oak forests we find the white Spanish broom (Cytisus multiflorus) and the rare Solomon's seal (Polygonatum odoratum). Bird species: great spotted woodpecker (Dendrocopus major), chaffinch (Fringilla coelebs), griffon vulture (Cyps futvus) and raven (Corvus corox). Special mention goes to the giant peacock moth (Saturnia pyri), the largest nocturnal moth in Europe (a wing span of up to 15 cm) and the demoiselles damselflies (Calopteryx spp).

HANDICRAFT: traditional embroidery with chestnut peel; basketry in chestnut tree wood.

GASTRONOMY: soup of sarapatel; lamb stew; cachafrito of little goat; alhado of dogfish; thin bread with chestnuts. Sweets (chestnut cake, apple boleima, aramenho pie). Chestnut (Protected Designation of Origin).

Recommended season

This walking path can be done throughout the year. Nevertheless, users must be aware of high temperatures during summer time and some slippery points during winter and rainy days.



> Place of Interest

REMARKABLE CORK OAK

The geomorphological formations and the altitude of the Serra de São Mamede cause a greater retention of Atlantic moist winds, thus ensuring the existence of a hot Mediterranean climate, with some humidity, responsible for creating excellent conditions for the development and occurrence of some species. This is the case of cork oak (*Quercus suber*) which, although widely distributed throughout the country, it is here in Alto Alentejo that it establishes its domain, forming well-developed Mediterranean *montados*, with many trees of notable size.

> Walking code

Follow sign-posted trails only. / Respect private property. / Avoid making unnecessary noise. / Do not disturb the animals. / Do not collect or damage plants or rocks. / Do not litter and leave no trace of your visit. / Do not light fire and do not throw cigarettes on the ground. / Be kind to local people. / Beware of cattle. Although gentle, they do not like strangers approaching their young. / Leave the gates as you found them. If they are closed, be sure they remain well shut.

Useful contacts

Town Hall of Marvão: +351 - 245 909 130 Municipal Tourist Office: +351 - 245 909 131 SOS Emergency: 112 SOS Forest: 117 Medical Center: +351 - 245 909 100 Anti-Poisoning Information: +351 - 217 950 143 GNR (Republican National Guard): +351 - 245 993 617 Fire Department: +351 - 245 920 135 Village Hall of Santa Maria de Marvão: +351 - 245 993 832









> Walking path description



Cork oak forest. This path crosses through one of the finest areas of cork oaks of the Serra de São Mamede Nature Park.


From the outset and despite the uneven landscape terrain, it becomes apparent that this is the kingdom of the cork oak. Continuous tree groves of this species, only interrupted by the granite outcroppings and the cultivated valleys, accompany us for most of the pathway. Along this path we will find a set of three small border towns, Galegos, Monte de Baixo and Pitaranha, which suggest a close complicity with their Spanish counterpart, La Fontañera, an area where smugglers used to traffic coffee. Narrow and winding paths, sometimes on medieval stone-paved roadways flanked by walls and hidden in the shade of leafy oak trees, were once smugglers' paths. Now, they guide us through the same landscapes but on other adventures. On the way up to Pitaranha we get views to the hill of Marvão Castle. Already on the outskirts of the village we can see part of the Porto de Roque ridge, a steep crag that is part of a narrow but long rocky ridge that extends along the border and serves as a shelter for colonies of griffon vultures, a large gliding bird which often patrols these border skies.

(23)









Thank you! | Obrigada!

QUESTIONS WELCOME







European Union European Regional Development Fund